climate change initiative

→ CLIMATE MODELLING USER GROUP

The CMUG Earth Observation Foresight Report

Richard Jones, Met Office Hadley Centre, CMUG Science Lead, with thanks to all CMUG partners and many CCI ECV projects for inputs

A. Benedetti, J-C Calvet, F. Cheruy, T. Crocker, F. Dobles-Reyes, R. Dragani, A. Lauer, D. Notz, D. Olonscheck, P. Ortega, U. Willen, (CMUG) and A. Bartsch, J. Boutin, M. Buchwitz, A. Ducharne, D. Ghent, T. Lavergne, C. Merchant, F. Paul, S. Sathyendranath, S. Simis (ECV projects)



ESA UNCLASSIFIED - For Official Use

> += = := || = ±= = || || = = = := = @ || = += != ₩ **'= ||**

D1.2: Earth Observation Foresight Report

Aim: To assess requirements for Earth Observation developments to provide support to the climate modelling and information community

Objective: To inform the new ESA Climate Programme proposal for 2022 via a broad community consultation

Lead author: Richard Jones, CMUG Science Leader Contributing authors from all CMUG partners (ECMWF, IPSL, MPI-Met, Meteo France, BSC, DLR, SMHI) and Science Leads from 10 CCI ECV projects.

Review by climate modelling/information/services stakeholders



Report Structure

- 1. High Level Drivers of Requirements for EO data, information and services
- 2. Climate information and services requiring EO data and research
- 3. EO activities required to enable and deliver the information and services
- 4. Conclusions/Recommendations



High level drivers (1)

UNFCCC requirements for information on multiple aspects of climate change:

- Monitoring
- Attribution
- Projections
- Implications
- Response options

Science base provided by IPCC WGI, II and III assessments and Special Reports

- Requires indicators and measurements of:
 - the causal factors of climate change (e.g. GHGs, land cover change)
 - changes in the physical climate, natural and human systems
 - trends in vulnerability and exposure factors (e.g. urbanization, land-use)
- Leading to improvements in scientific understanding (e.g. WCRP Lighthouse activities)
- Supporting better predictions of future impacts/responses via assessment of:
 - needs for adaptation and building resilience
 - mitigation options

Climate Modelling User Group

CMUG | 04-Oct-2021 | Slide 4

4

High level drivers (2)



- SDGs have multiple climate sensitivities,
- agriculture
- water
- health
- infrastructure
- •

These are at risk from climate-related hazards so building resilience in the relevant sectors and systems can contribute significantly to SDG attainment

Climate Modelling User Group



CMUG | 04-Oct-2021 | Slide 5

High level drivers (3)

UN Sendai Framework for Disaster Risk Reduction (2015–2030)

Priorities:

- 1. Understanding (e.g. vulnerability, exposure, hazard characteristics)
- 2. Strengthening governance and management
- 3. Investing in resilience
- 4. Enhancing preparedness, response capacity, and recovery

Examples related to climate:

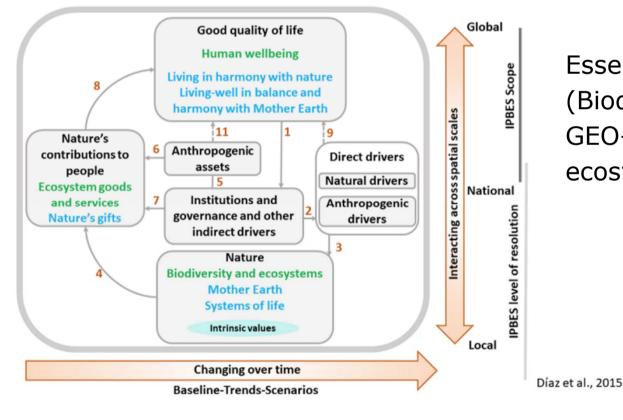
- Improve understanding of current and projected future risks from climate hazards
- Development of risk reduction strategies: early warning systems, index insurance
- Assess potential for future intolerable risks (links back to UNFCCC/PA Article 8)

Climate Modelling User Group
CMUG | 04-Oct-2021 | Slide 6

Biodiversity and Ecosystem Services

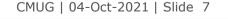
High level drivers (4)

UN Convention on Biological Diversity (UNCBD) and the Intergovernmental Science–Policy Platform on Biodiversity and Ecosystem Services (IPBES)



Essential Biodiversity Variables (Biodiversity Observation Networks: GEO-BON) - *e.g.* phenology, NPP, ecosystem extent and fragmentation.

*



High level drivers (5)

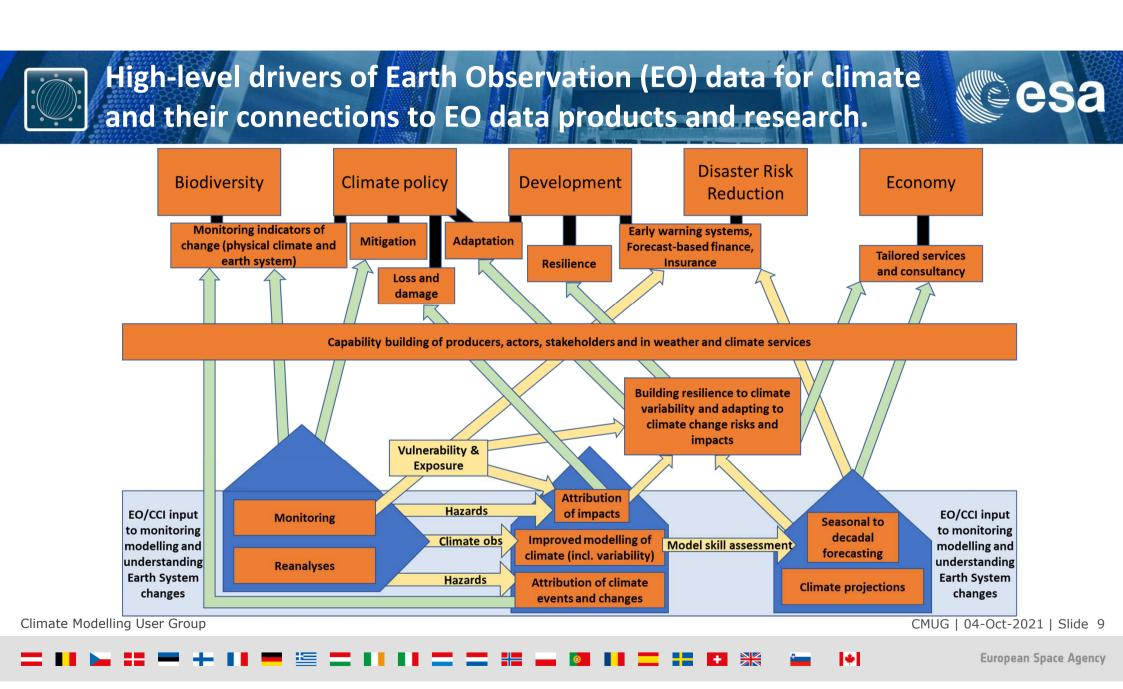
Economy (with links to SDGs, UNFCCC mitigation etc.)

Many climate-sensitive sectors of the economy would benefit from improved climate information and prediction, e.g.

- agriculture
- offshore engineering and maritime operations
- renewable energy (solar, wind, hydro, biofuels)
- workforce productivity (impact of heatwaves, vector borne diseases such as malaria, buruli worm, dengue, etc.)

Sustainable Economic Development

Economic development in some countries could become unsustainable as a result of future climate change, reversing recent progress in poverty reduction. Accurate predictions of future limitations and adaptation strategies are needed.



Climate Information Services Requiring EO (1)

Monitoring and Reanalysis

- Detection and <u>scientific understanding</u> of long term changes in climate and the functioning of the Earth System (e.g. water, carbon, energy cycles)
- Anthropogenic drivers of change (e.g. GHG sources and sinks, land cover)
- Monitoring of <u>natural resources</u> (e.g. water resources and quality, land cover)

Modelling and Attribution of Climate Variability, Change and Impacts/Risks

- Accurate climate and impact attribution and prediction relies on accurate models, and therefore on <u>model verification</u> and <u>process evaluation</u> against observations.
- Attribution of impacts/risks to changes in hazards needs observations of changes in possible confounding factors of vulnerability and exposure
- High resolution fields for model downscaling

Climate Modelling User Group
CMUG | 04-Oct-2021 | Slide 10

Climate Information Services Requiring EO (2)

Seasonal to Decadal Forecasting

To inform society and decision makers in climate-sensitive sectors (agriculture, energy, tourism, health)

• Long term ECVs are essential for model initialisation and validation

Building Climate Resilience and Adaptation

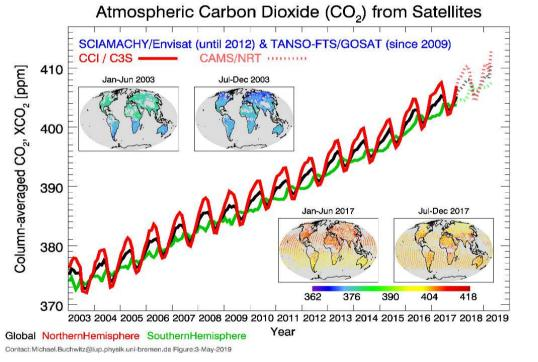
- Downscaling climate predictions to understand local impacts
- Provision of detailed local information required to design interventions to build resilience to future climate change (e.g. mapping of mangroves, forests, wetlands, lake water quality, glacier water resources, soil degradation, urban expansion and heat islands, air quality, etc)



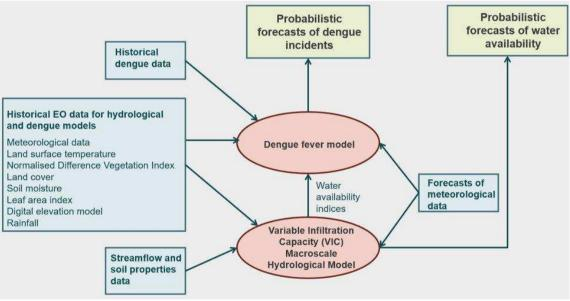


Global average and regional patterns of CO₂

Building and verifying models of predicting seasonal dengue fever outbreaks







4

Climate Modelling User Group

CMUG | 04-Oct-2021 | Slide 12

Improving Assimilations and Reanalysis

 e.g., Develop assimilation of land observations to improve reanalysis (ERA5-Land is a land model driven by the atmos reanalysis, not a model analysis of land observations)

EO activities required to enable and deliver (1)

 Give high priority to data-poor regions, poorly observed parameters, regions sensitive to change, and key measurements with inadequate temporal resolution.

Attribution and Modelling of Climate Variability and Change

- Cross-ECV budget/cycle analysis: provide observational constraints to improve model capabilities to predict future changes. Would also highlight key gaps in the observation network.
- New short-term ECVs for model process evaluation (e.g. EarthCARE)

Climate Modelling User Group

CMUG | 04-Oct-2021 | Slide 13

EO activities required to enable and deliver (2)

New and Improved Climate Data Records

- R&D to integrate data from new/future instruments: *e.g.* Sentinels, S-HPCMs, S-NGs, Earth Explorers, Altius, TRUTHS, MTG/Metop-SG, ...
- New GCOS requirements: e.g. GHG fluxes; better cross-ECV consistency to address climate cycles and budgets
- R&D to integrate valuable data from early instruments (~1960-1990), including data rescue activities (e.g. to collect regional direct broadcast archives)
- New ECV products: e.g. Vegetation Optical Depth, sea-ice snow depth, snow albedo, melt pond coverage, ...
- High resolution data sets for local adaptation activities (*e.g.* support to international development projects, civil protection agencies, NGOs)
- Respond to specific requirements from climate services

Climate Modelling User Group

CMUG | 04-Oct-2021 | Slide 14



Conclusions and recommendations (1)

New observations (selected suggestions):

More on hydrological cycle (water levels, river flow, wetlands)

More on vegetations/ecosystems – e.g. vegetation optical depth, sea-grass, corals

Carbon aerosols from biomass burning and fires

Continuity in and improvement of existing observations

Including data rescue, reprocessing, uncertainty estimation, inter-ECV consistency

Integrating ECVs, modelling and in-situ observations for applications

Including for budgets, important cycles and key quantities such as permafrost

Modelling and climate science

Understanding processes, improved reanalyses, model evaluation and constraints Building capability – in both users/stakeholders and producers/researchers

Climate Modelling User Group

CMUG | 04-Oct-2021 | Slide 15

In addition to the general themes from the previous slide of:

- underpinning work of developing new observations and maintaining/enhancing current observations;
- integrated multi-ECV and modelling work focused on important processes/system component and earth system cycles;

other important cross-cutting activities should include:

- technical work on collating, documenting and disseminating data products including assessments of their uncertainties;
- work defining project/programme outcomes involving interactions between and building capability of stakeholders involved in using, communicating and producing the information or services.

Climate Modelling User Group
CMUG | 04-Oct-2021 | Slide 16