

aerosol_cci





Aerosols

CMUG CCI project integration meeting, Toulouse, 14-16 May, 2012

<u>Gerrit de Leeuw (FMI/UHEL)</u>, Thomas Holzer-Popp (DLR) & the Aerosol_cci team

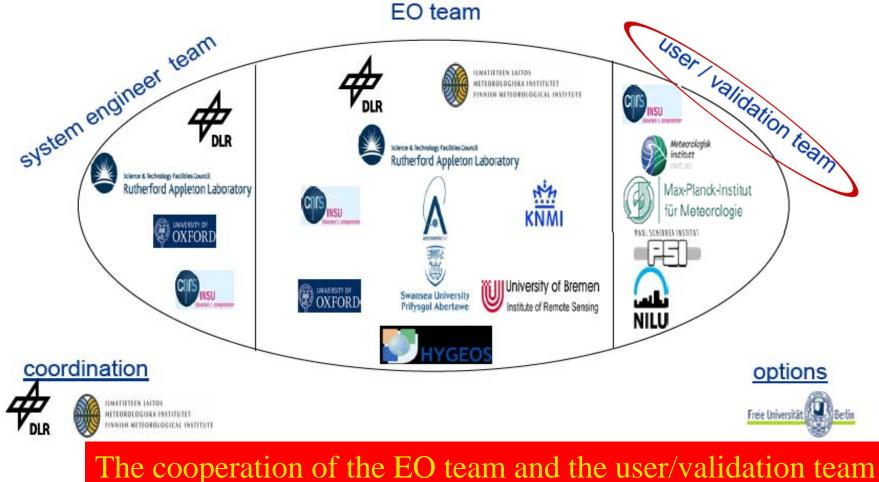






aerosol_cci team





appeared extremely useful for algorithm improvement !

ILMATIETEEN LAITOS HETEOROLOGISKA INSTITUTET FINNISH METEOROLOGICAL INSTITUTE

Aerosol-cci





ESA climate change initiative (CCI):

- The goal of the ESA climate change initiative is to produce essential climate variables (ECV) using satellite data, following GCOS requirements
- Users and advisors: climate change community
- Focus on European satellites; not exclusively
- 13 different areas, among which aerosols

Aerosol-cci:

- Started July 2010, 3 years
- Work closely with AEROCOM
- Independent validation

Aerosol-cci brings together the most prominent European aerosol retrieval groups

Non-European groups contribute

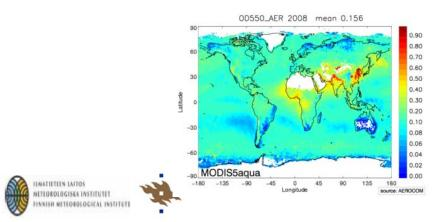
- Initial focus on understanding differences between different algoritmhs and algorithm improvement
- Baseline algorithms: status at start of project
- Round Robin for 4 months in 2008: March, June, September and December

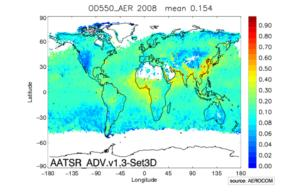


esa Over-arching scientific challenges



- Requirements (GCOS, Users)
 - At the start of the project, no algorithm could meet the requirements
 - All algorithms provided different baseline results
 - Results from all algorithms were less good than the "standard" (MODIS, MISR)
- Understand differences between algorithms
- Can algorithms be improved to meet requirements?
- Can algorithms be improved to provide results closer to the "standard"?
- Are the results good enough to provide useful ECVs??

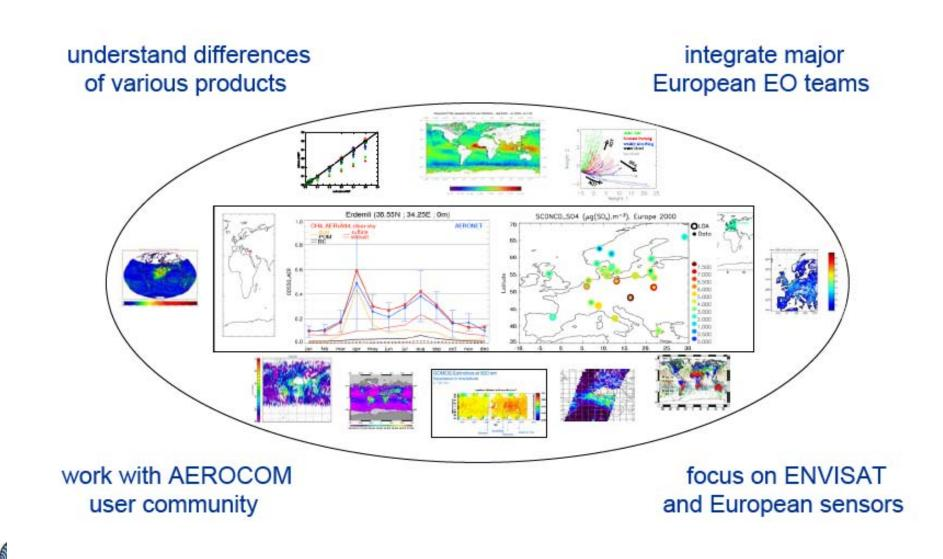






Aerosol-cci









- An aerosol is a suspension of particles in a medium, in this case the atmosphere
- Often the term "aerosol" only refers to the particles
- These particles have many degrees of freedom:
 - Size (<10 nm to > 100 µm)
 - Concentrations depend on size and can vary from ~60 in the clean atmosphere to over 10⁶ in the polluted atmosphere
 - These paramters depend on sources, transformation processes, removal
 - Chemical composition very variable depending on sources
 - Chemical composition varies with size
- As a consequence, the optical properties, used in the retrieval, are very variable
- All of these vary by region
- Short life cycle (hours-days)







Specific challenges (Aerosol retrieval)



- Presence of clouds
 - Clouds have a much larger reflectance than most aerosols
 - Sub-visible clouds (e.g, high Ci) hard to detect and correct for
- Underlying surface
 - Dark?
 - Surface reflectance surfaces can overwhelm the aerosol reflectance
- Separation of aerosol signal at TOA from that of clouds and surface very important
- and often inadequate!
- Trace gases
- Error estimates (very important!)







Specific challenges (Instruments)



- Information content
 - Instruments usually not designed for aerosol retrieval
- Instrument calibration
- Instrument signal stability:
 - Drift
 - Degradation
- Validation
- For multiple view: collocation of views





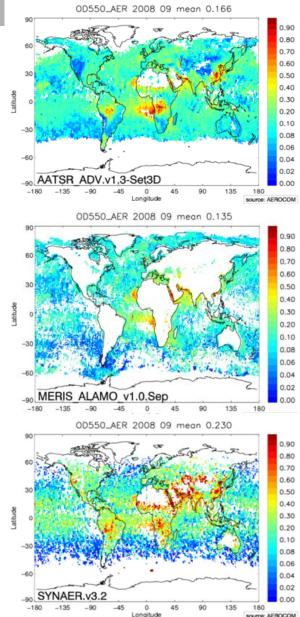


Aerosol retrieval algorithms



- AATSR ADV (FMI / Univ. Helsinki)
- AATSR ORAC (Oxford University / RAL)
- AATSR SU (Swansea University)
- AATSR+SCIAMACHY SYNAER (DLR)
- MERIS standard (testing by HYGEOS)
- MERIS ALAMO (ocean only, HYGEOS; complimentary retrieval)
- MERIS BAER (Univ. Bremen)
- PARASOL (ocean only; LOA)
- OMI AAI (KNMI)
- GOMOS stratospheric extinction profile (BIRA)

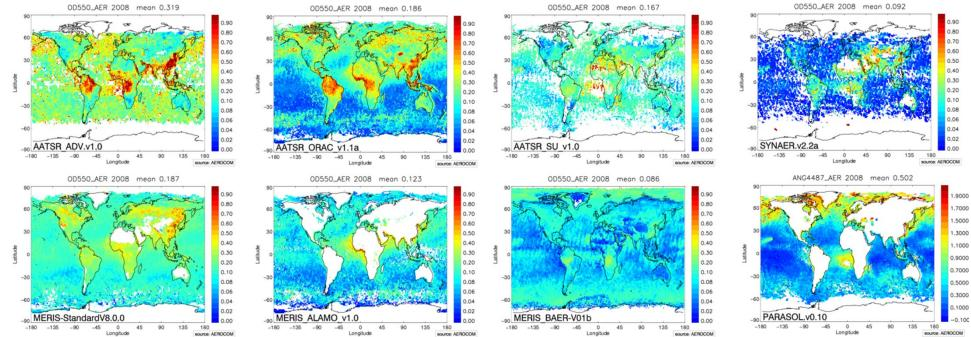






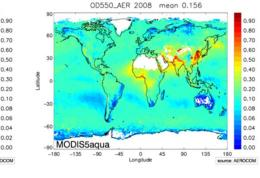
Baseline algorithms



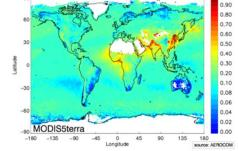


Reference data sets:

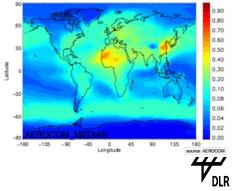
OD550_AER 2008 mean 0.144 0.80 0.70 0.60 0.50 0.40 0.30 0.20 0.10 0.08 0.06 0.04 **SR V22** 0.00 -45 0 Longitude 45 135 90 -135 -90 180 source: AEROCOM METEOROLOGISKA INSTITUTET FINNISH METEOROLOGICAL INSTITUTE



0D550_AER 2008 mean 0.163



OD550_AER 2000 mean 0.112



Aerosol-cci

esa Response to scientific challenges



1. Understand the strengths and weaknesses of each algorithm.

- Analysis and comparison of algorithms
- Comparison of products for September 2008 (global)
- Sensitivity to major assumptions and modules:
 - optical aerosol properties
 - cloud masking
 - surface treatment.
- Selection of individual algorithms for the round robin exercise
- 2. Round robin exercise: Characterization of product uncertainties and pixel errors
 - inter-comparison of 4 months of global data (1 month per season) with
 - ground-based reference datasets (AERONET)
 - other satellite data (MODIS, MISR)
- 3. Identify best modules or combinations of modules for each sensor
- 4. Production and validation of annual global datasets for 2008 (other years are optional) including their uncertainties.

ILMATHETEN LAITOS ALEEOROLOGISKA INSTITUTET FIXNISH METROROLOGICAL INSTITUTE





Aerosol-cci (activities)

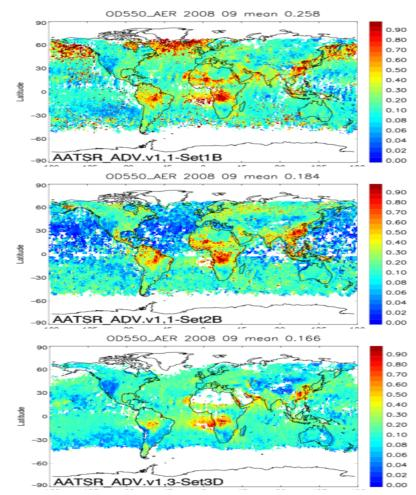


- AATSR L1 corrections (drift)
- Systematic tests: run algo's in a harmonized way to determine strengths and weaknesses
 - Aerosol models
 - Cloud mask (on-going)
 - Surface (on-going)
- Improve algorithms
- Implementation non-spherical particles
- Validation and comparisons
- Error characterization
- September 2008
- Round Robin for 4 months





September 2008



Sets 1,2, 3 refer to how the fine and coarse mode models were combined



Aerosol Components



aerosol component	refract index real p. (55µm)	refract index imag p. (.55µm)	reff (µm)	geom. st dev (σ_i)	variance (ln σ_i)	mode#. radius (µm)	comments	aeroso layer height
Dust	1.56	0.0018	1.94	1.822	0.6	0.788	non- spherical	2-4km
sea salt	1.4	0	1.94	1.822	0.6	0.788	AOD threshold constraint [#]	0-1 kn
fine mode weak-abs	1.4	0.003	0.140	1.7	0.53 te <mark>1.N</mark>	/lix FM1	Combinati & FM2 > & CM2 :	FM
fine mode strong-abs	1.5	0.040	0.140	1.7	0.53 - 3.N	Aix FM &		of <i>a pric</i>
ubovik et al., 2002						AERONET climatology		

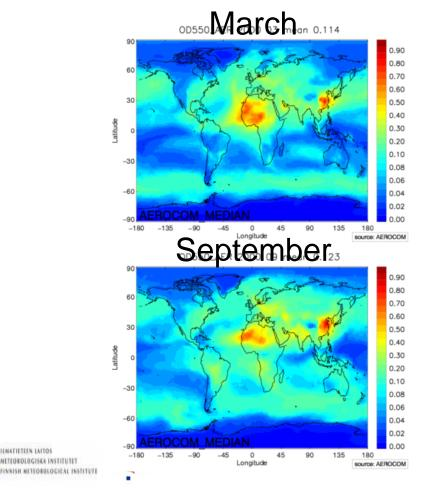


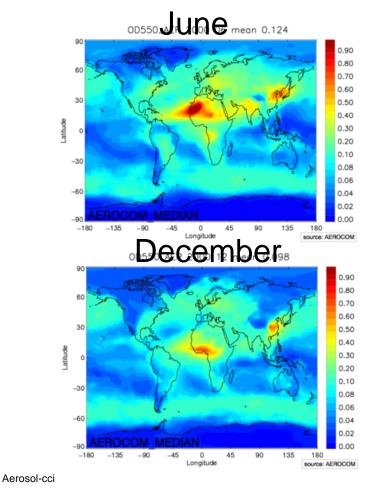
LNATIETEEN LAITOS

AEROCOM Climatology



AEROCOM median, monthly distribution of aerosol components, derived from 12 global models; only used as a priori for the occurrence of aerosol types /mixtures, per region and per month, AOD is not used

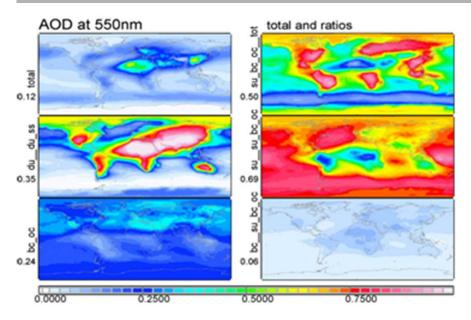


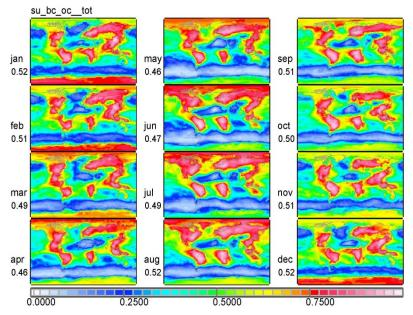




Aerosol Climatology AEROCOM median







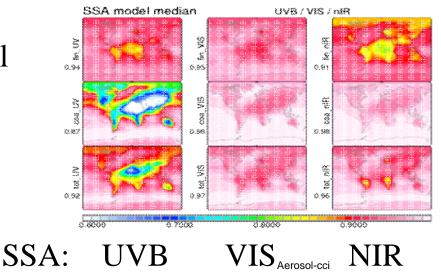
AOD fractions; example: annual

LEMATIETEEN LAITOS

METEOROLOGISKA INSTITUTET

FINNISH METEOROLOGICAL INSTITUTE

esa



Fine mode fraction; example: monthly



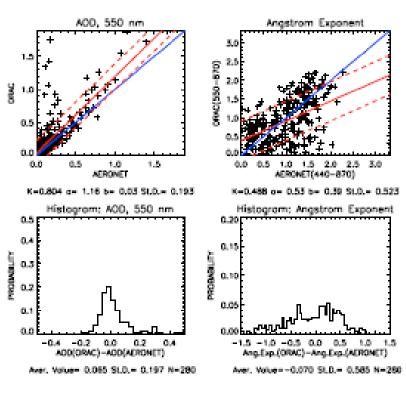


Analysis tools



- ICARE statistical intercomparison (level2)
 - versus AERONET
 - versus other satellites (MODIS, MISR, POLDER)
- MPI scoring (level2)
 - Spatial and temporal patterns, bias, noise
 - versus AERONET
- AEROCOM model intercomparison (level3)

ICARE L2 for ORAC, 4 months over ocean:









0.40

0.30

0.20

0.10

0.08

0.02

0.00

source: AEROCON

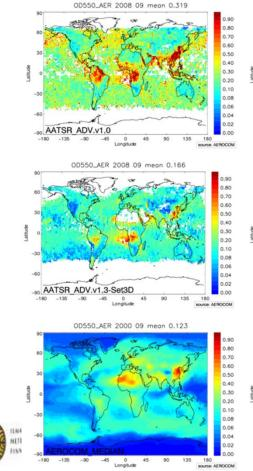
Top to bottom:

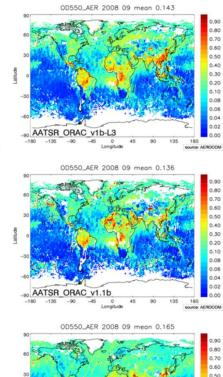
esa

Baseline,

RR results (best algorithm selected by each group), Comparisons with AEROCOM median and other algorithms

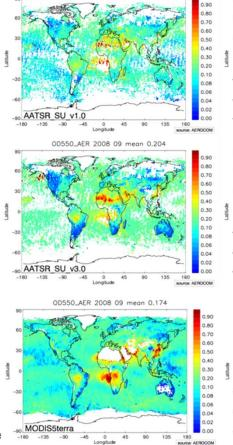
OD550_AER 2008 09 mean 0.167

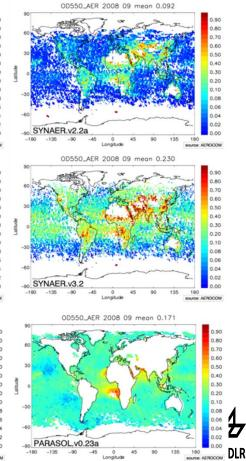




45 90 135

MISR V22



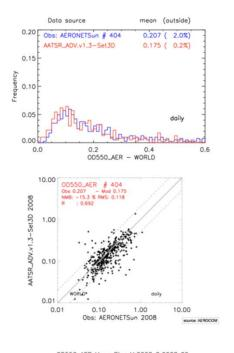


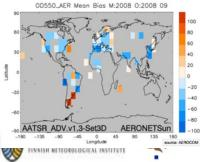


L3 comparisons

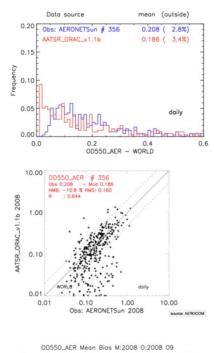


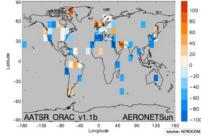
ADV:



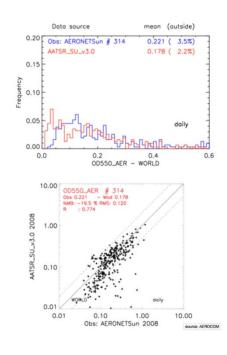


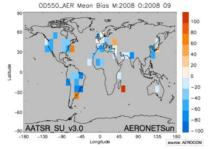
ORAC:





SU

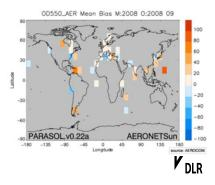






PARASOL (ocean only) 0.20 Obs: AERONETSun # 373 0.191 (1.6%) PARASOL.v0.220 0.216 (2.1%) 0.15 0.10 0.05 daily 0.00 0.0 0.2 0.4 0.6 OD550_AER - WORLD 10.00 OD550_AER # 373 Obs 0.191 - Mod 0.216 NMB: 13.1 % RMS: 0.0877 0.829 200 1.00 .v0.220 RASOL 0.10

0.01 0.01 0.01 0.01 0.01 0.00 0bs: AERONETSun 2008 000000 AEROCOM







- The Aerosol-cci work has lead to significant improvement of almost all retrieval algorithms, differences between algorithms have reduced and results are closer to the those of MODIS and MISR
- Algorithm improvement based on test results, possibly exchange of modules
- Most improvement obtained from:
 - intensive debugging and reconsideration of the codes
 - Improved cloud screening
 - Cloud edge detection and screening
 - Quality control and removal of suspect data
- Scoring based on statisitcs. L2, L3 give similar ranking for AATSR algorithms, with slightly better performance of one algorithm, but slightly better performance of other algorithm for other conditions
- Best solution is a combination of AATSR algorithms
- PARASOL and ALAMO ready for use over ocean
 - Other algorithms needs some more work







Anticipated outcomes



- Global AOD for 1 year (2008)
 - ATSR-2 for 1997
- Temporal resolution fom 1 day (single orbits) to 1 year
- Includes uncertainties per pixel
- Option for a complete series of ATSR-2 and AATSR observations (1995-2012)
- ENVISAT lost per 8 April 2012 (AATSR, MERIS, SCIAMACHY)
- Continuations with other sensors: PARASOL, SYNAER with GOME-2 / AVHRR
- Sentinel 3: SLSTR and OLCI (for AATSR and MERIS)







Product Specification



Product name	Parameter(s)	sensors	level	comment	
Tropospheric / total co	olumn products				
Single-sensor AOD / type	Multi-spectral AOD Aerosol type probability	ATSR-2 / AATSR MERIS POLDER	Level2,3	Multi-spectral AOD depending on instrument caabilitiesÅngström coefficient can be derived from multi-spectral AOD.	
Synergetic AOD / type	Multi-spectral AOD Aerosol type probability	AATSR/SCIAMACHY ATSR-2/GOME AVHRR/GOME-2	Level2,3		
AAI	Absorbing aerosol index averaging kernel	OMI SCIAMACHY GOME	Level2,3	Aerosol type may include information on fine / coarse mode fraction and chemical	
Merged AOD / type	Multi-spectral AOD Aerosol type probability	Combining several level2 with appropriate weighing	Level3	components, which together best describe the observations	
Aerosol type "climatology"	Aerosol type probability / dominant aerosol type	All AOD products	Level3	Based on one year of data	
Stratospheric products	3				
Extinction	Gridded extinction profile	GOMOS (SCIAMACHY)	Level3		



Acknowledgements



The Aerosol-cci project is supported by the European Space Agency ESA as part of the ESA climate change initiative.

The Aerosol-cci work is a collective effort of the Aerosol-cci partners, including both EO algorithm development teams, model and validation teams and system engineering teams. In particular the feedback from the modeling community has significantly contributed to the progress in EO algorithm development.









Thank you for your attention





Aerosol-cci